

### CITY OF WORCESTER

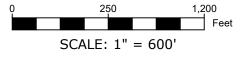
**DEPARTMENT OF** TRANSPORTATION AND MOBILITY

#### PAVING PLAN FOR STAFFORD ST



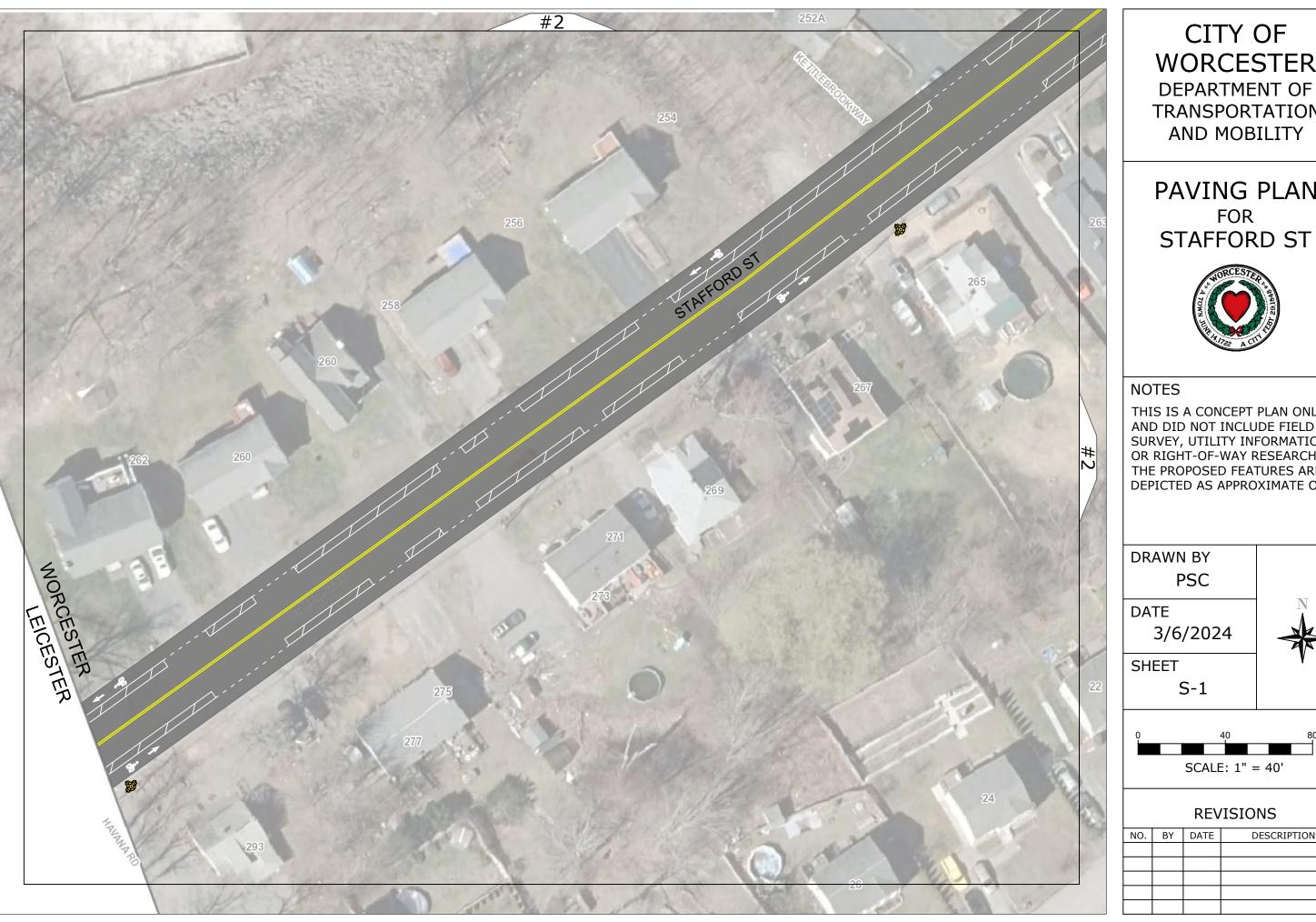
THIS IS A CONCEPT PLAN ONLY AND DID NOT INCLUDE FIELD SURVEY, UTILITY INFORMATION, OR RIGHT-OF-WAY RESEARCH. THE PROPOSED FEATURES ARE DEPICTED AS APPROXIMATE ONLY





#### **REVISIONS**

NO.	BY	DATE	DESCRIPTION



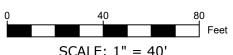
## WORCESTER

TRANSPORTATION AND MOBILITY

### PAVING PLAN STAFFORD ST

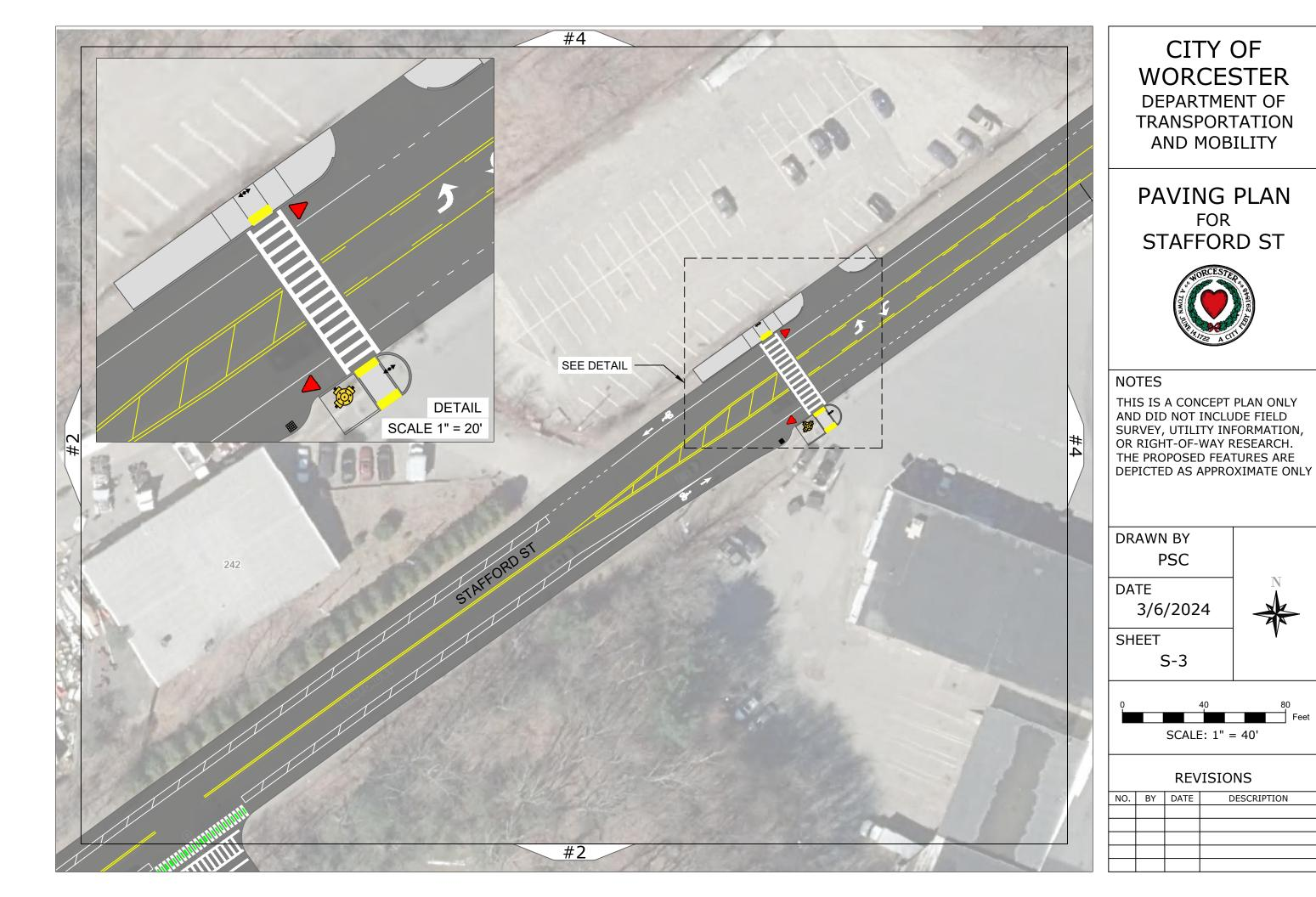


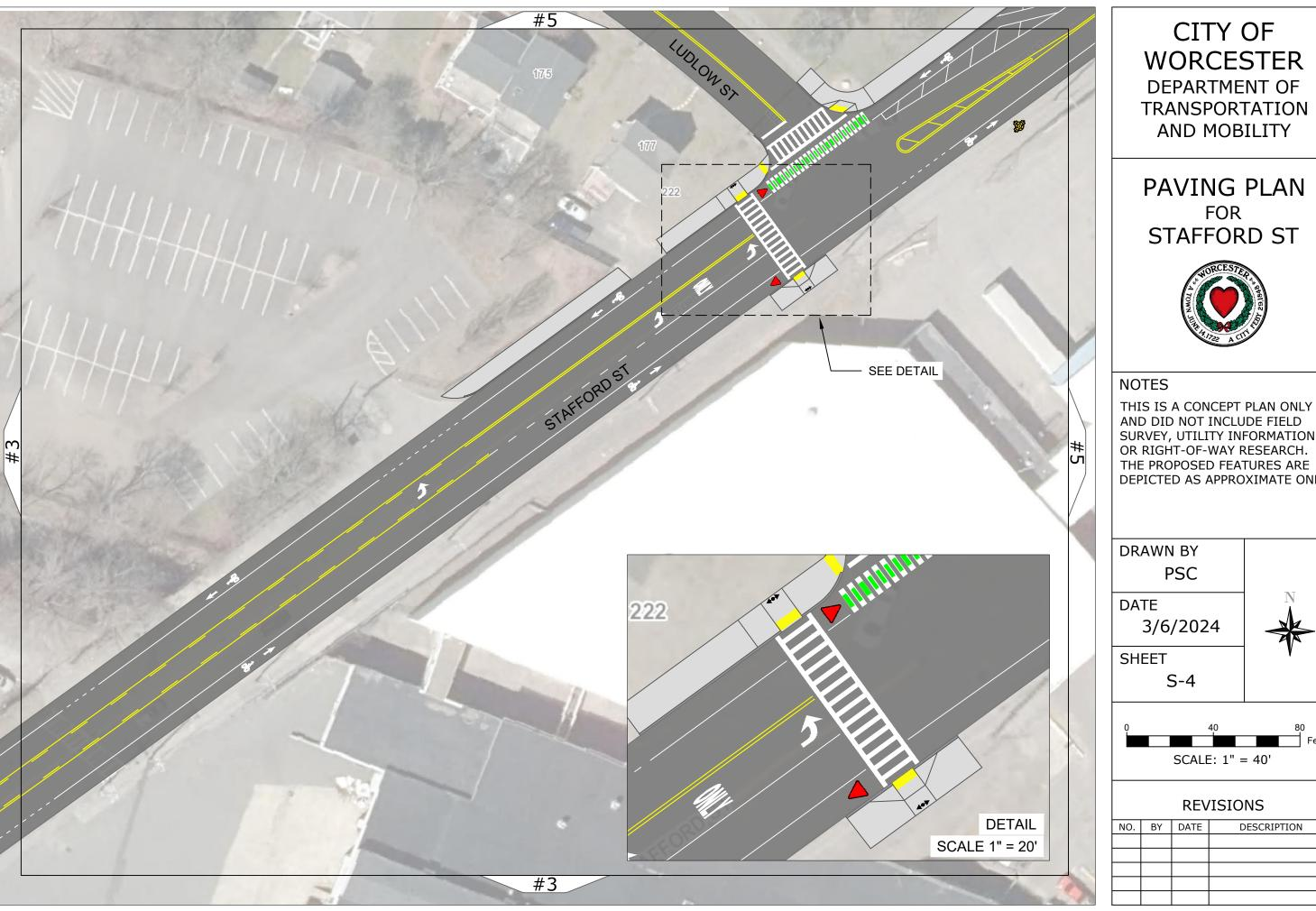
THIS IS A CONCEPT PLAN ONLY AND DID NOT INCLUDE FIELD SURVEY, UTILITY INFORMATION, OR RIGHT-OF-WAY RESEARCH. THE PROPOSED FEATURES ARE DEPICTED AS APPROXIMATE ONLY



NO.	BY	DATE	DESCRIPTION







## WORCESTER

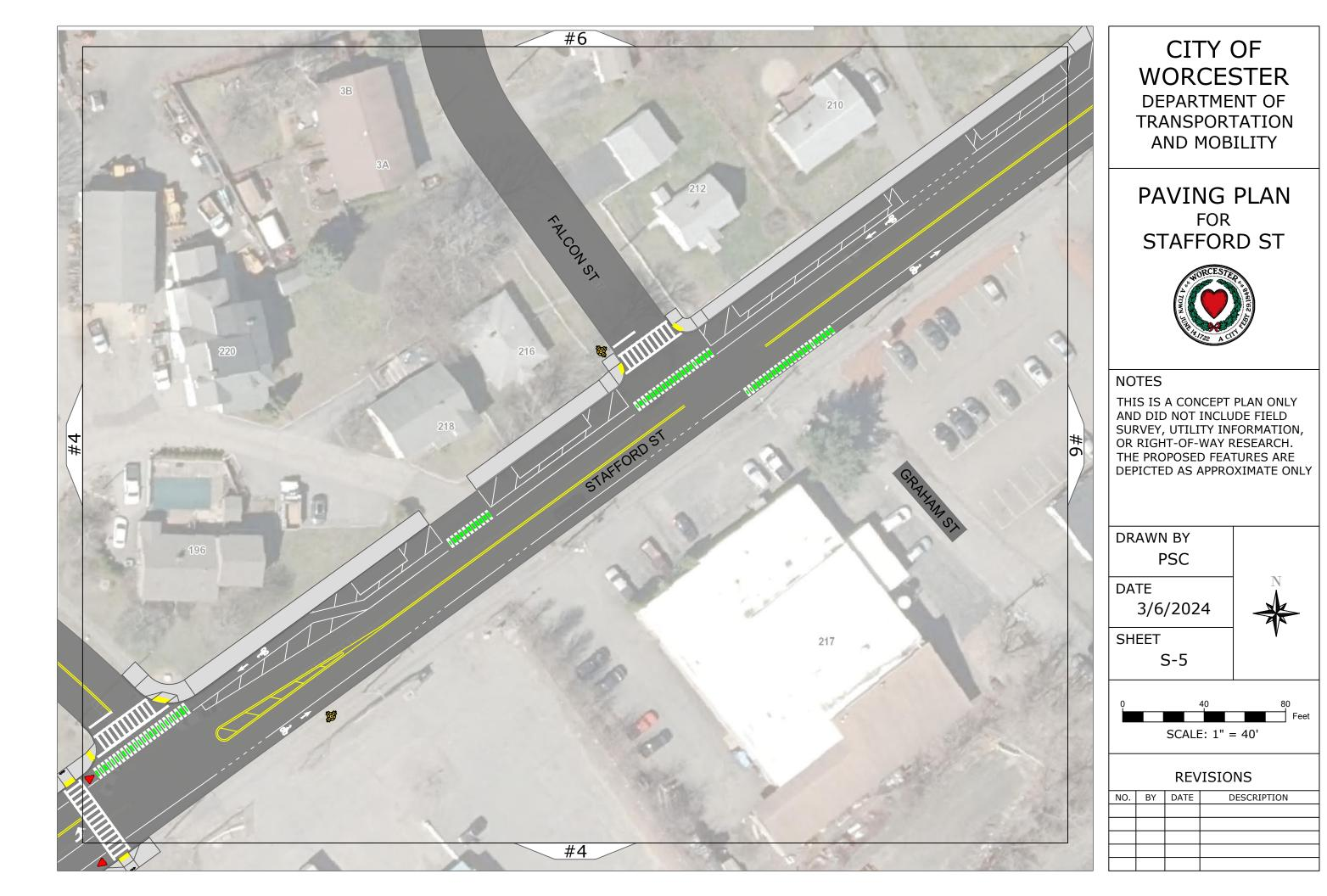
TRANSPORTATION AND MOBILITY

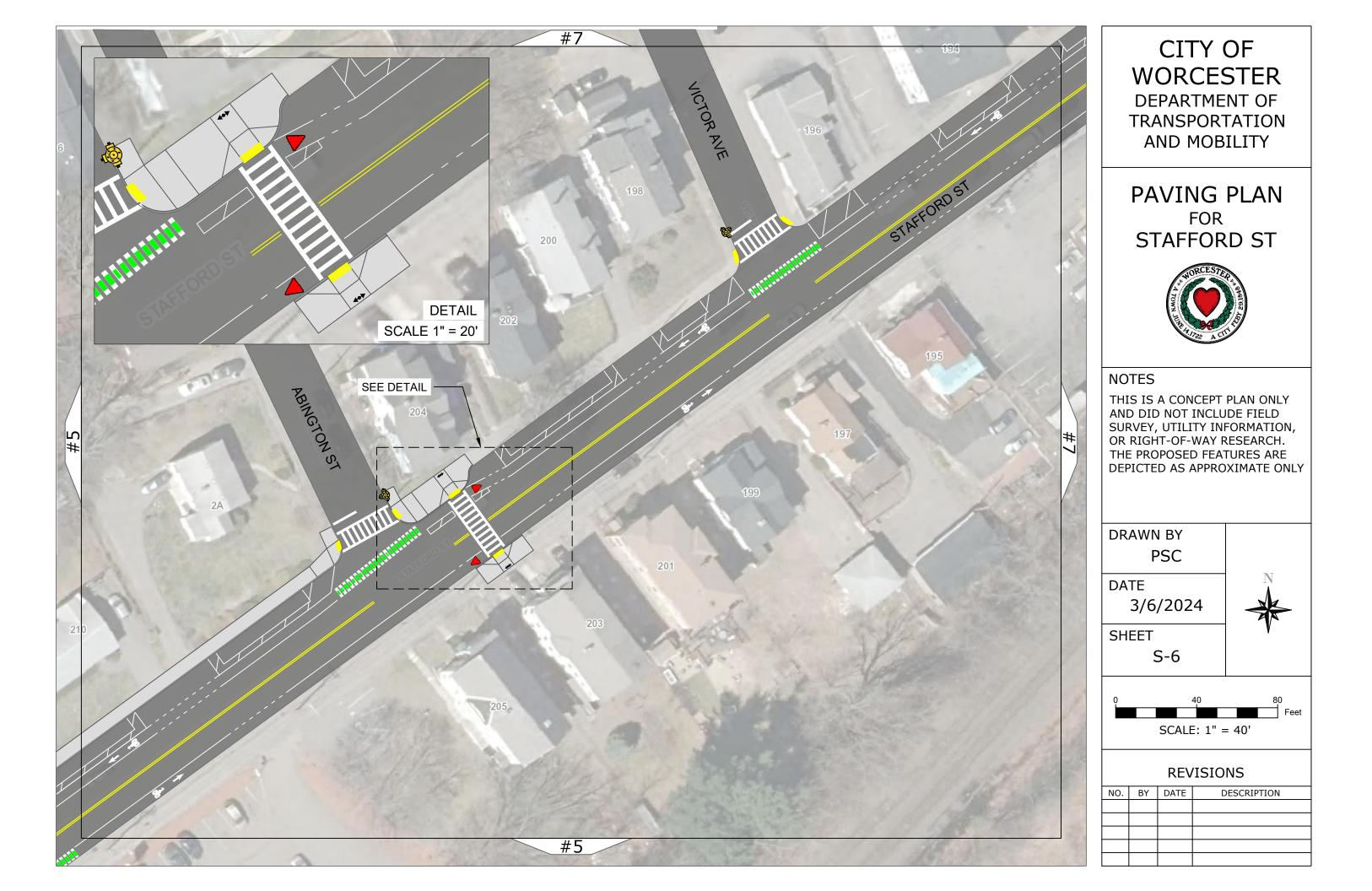
# PAVING PLAN

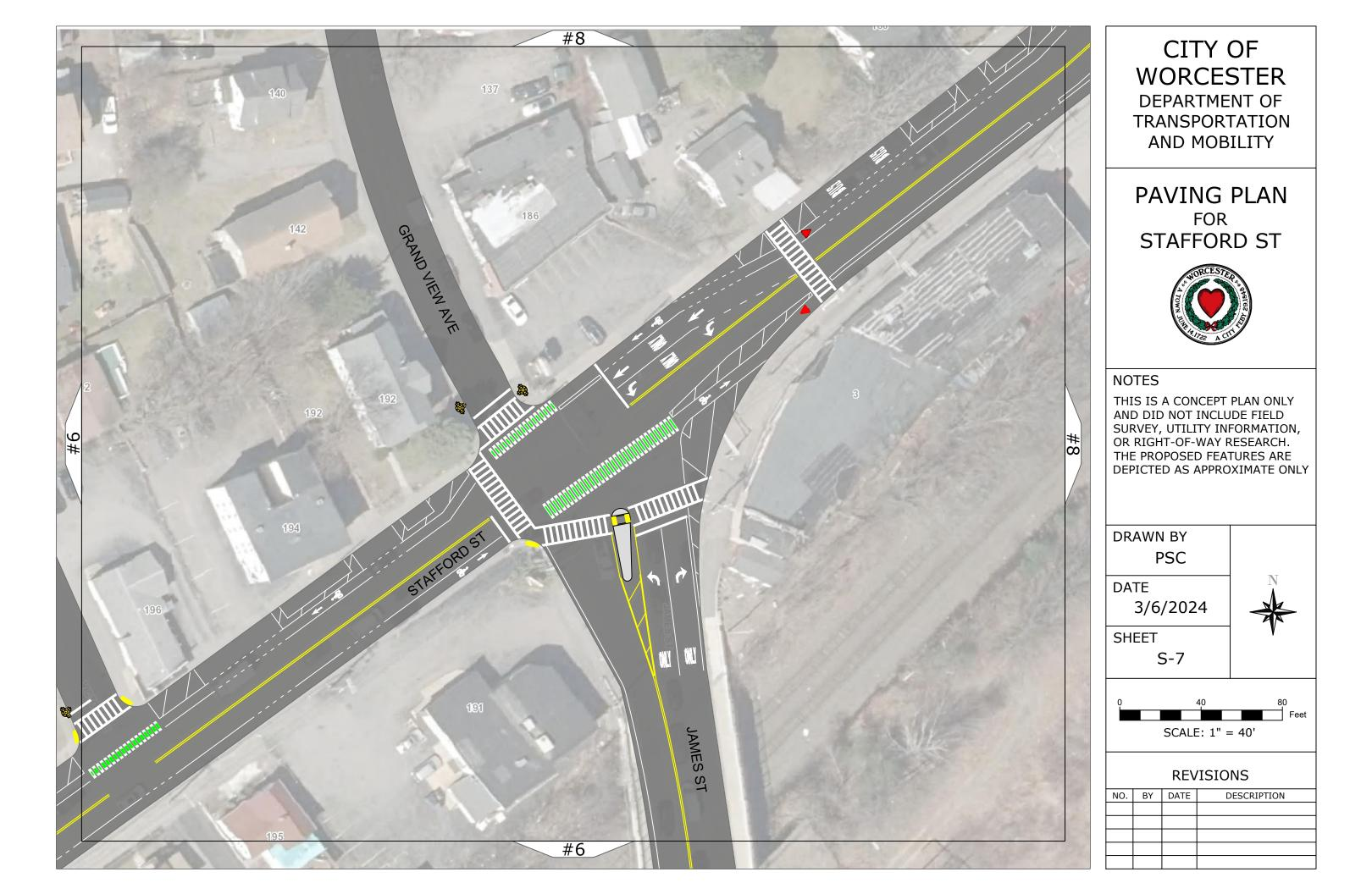
AND DID NOT INCLUDE FIELD SURVEY, UTILITY INFORMATION, OR RIGHT-OF-WAY RESEARCH. THE PROPOSED FEATURES ARE DEPICTED AS APPROXIMATE ONLY

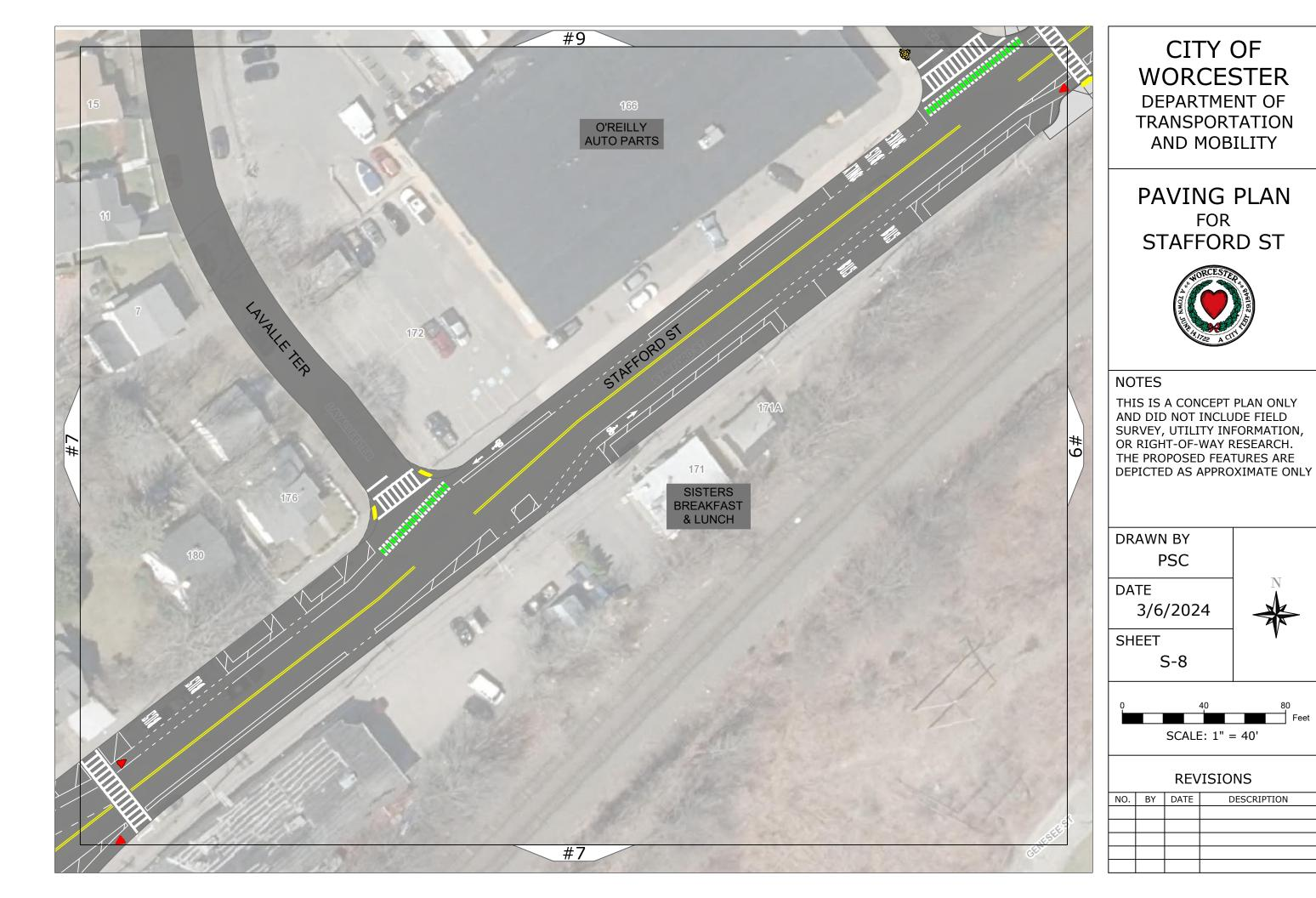


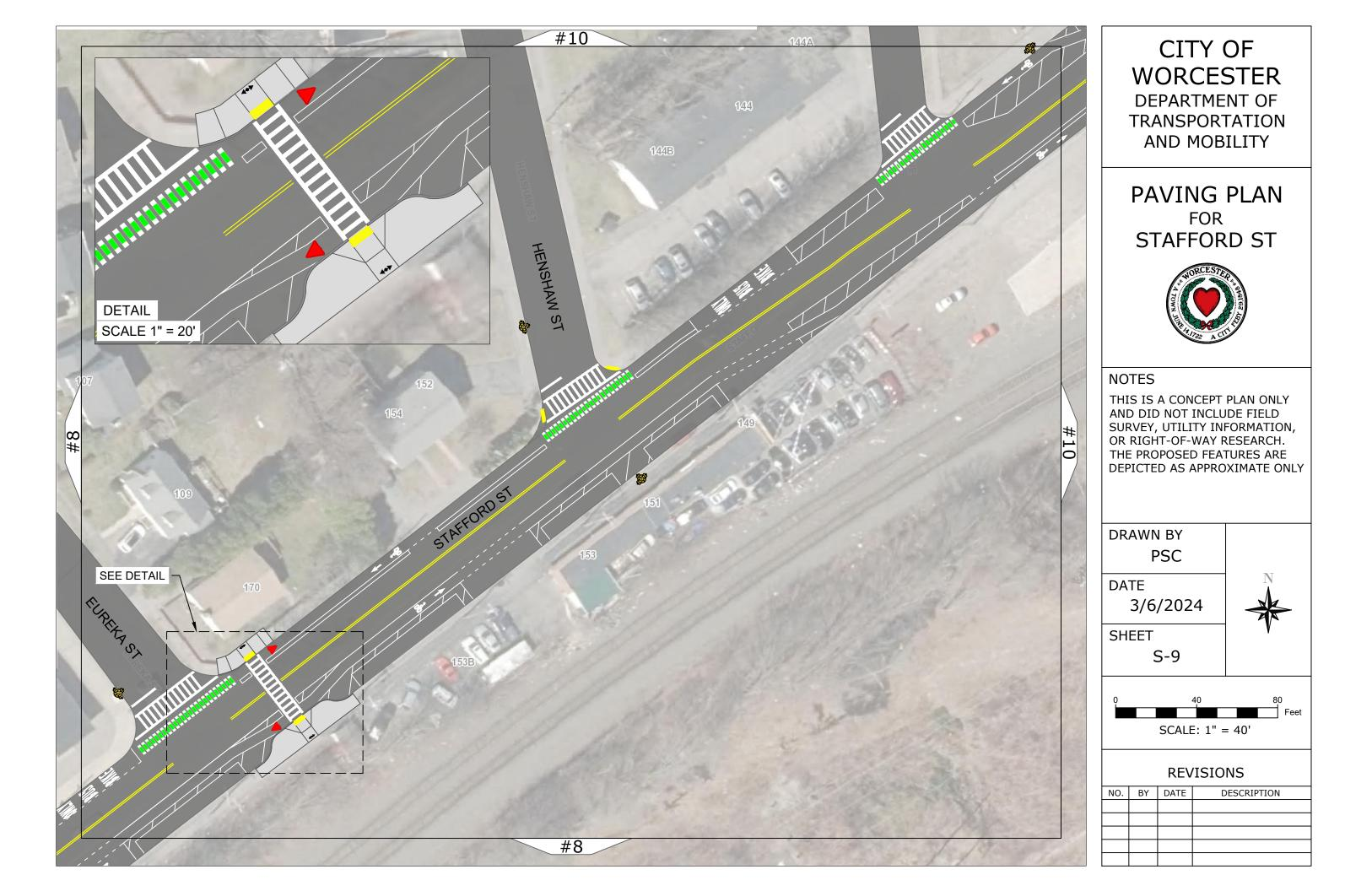
NO.	BY	DATE	DESCRIPTION













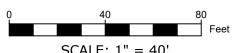
## WORCESTER

TRANSPORTATION AND MOBILITY

### PAVING PLAN STAFFORD ST

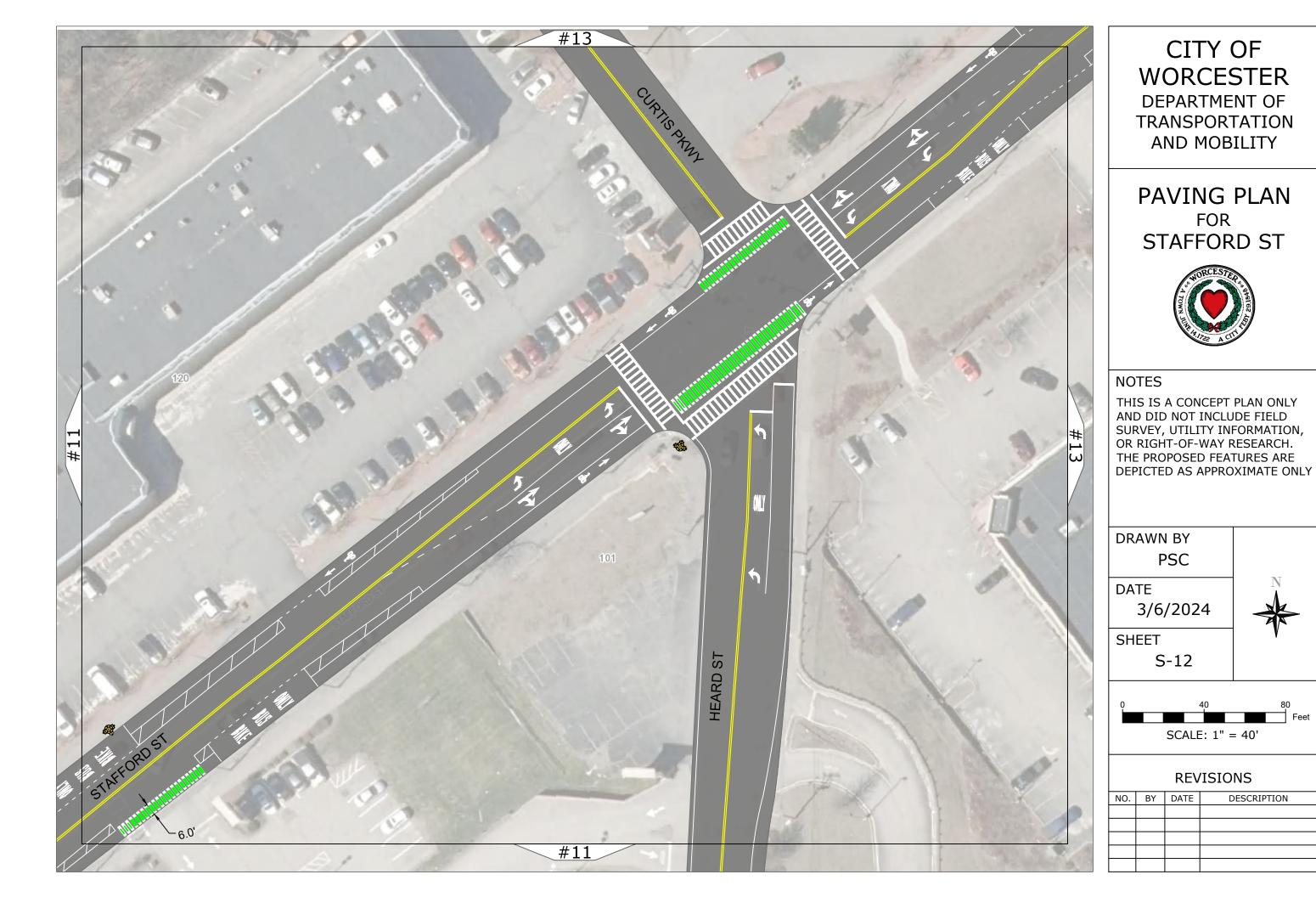


THIS IS A CONCEPT PLAN ONLY AND DID NOT INCLUDE FIELD SURVEY, UTILITY INFORMATION, OR RIGHT-OF-WAY RESEARCH. THE PROPOSED FEATURES ARE DEPICTED AS APPROXIMATE ONLY

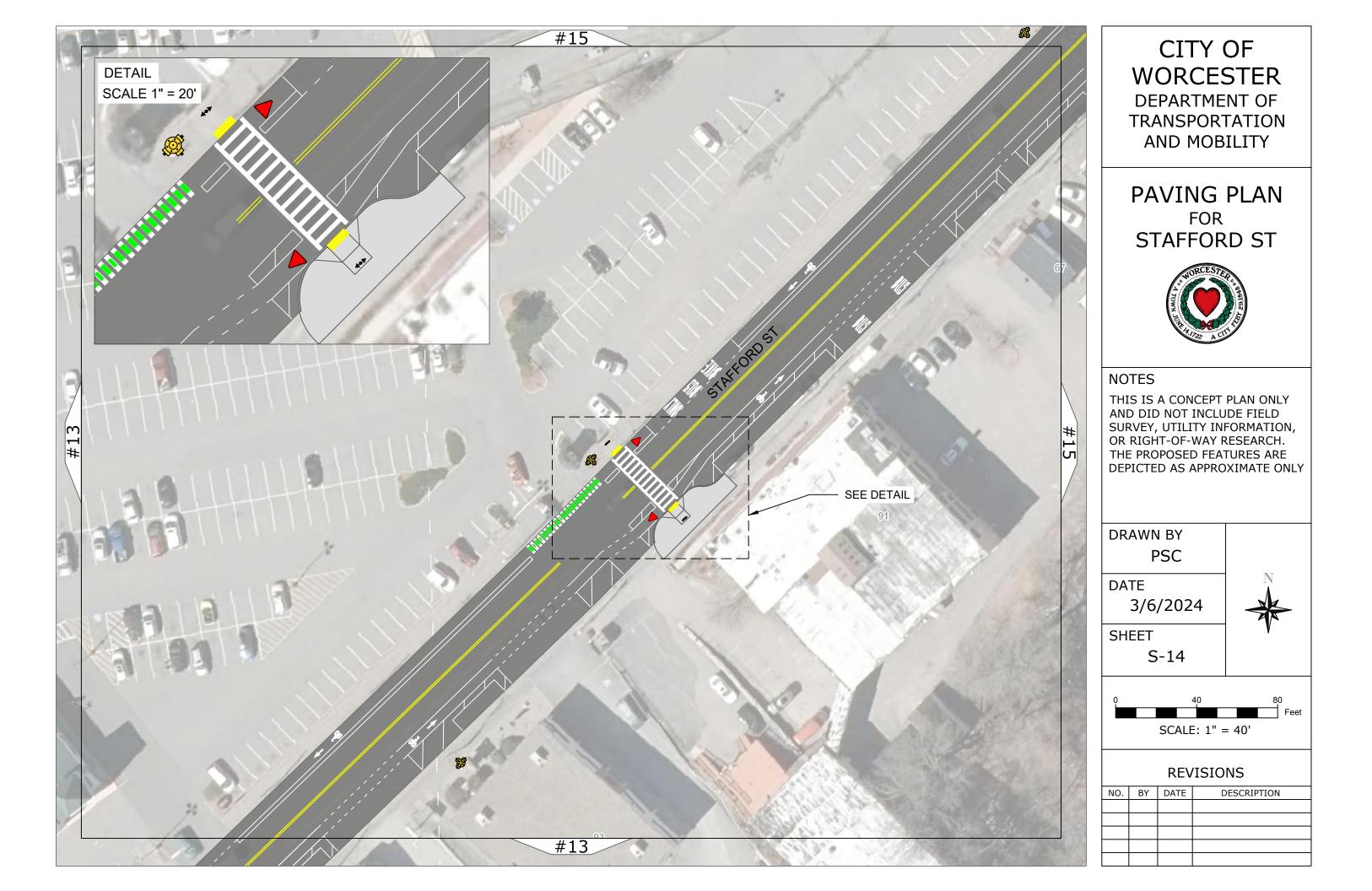


NO.	BY	DATE	DESCRIPTION

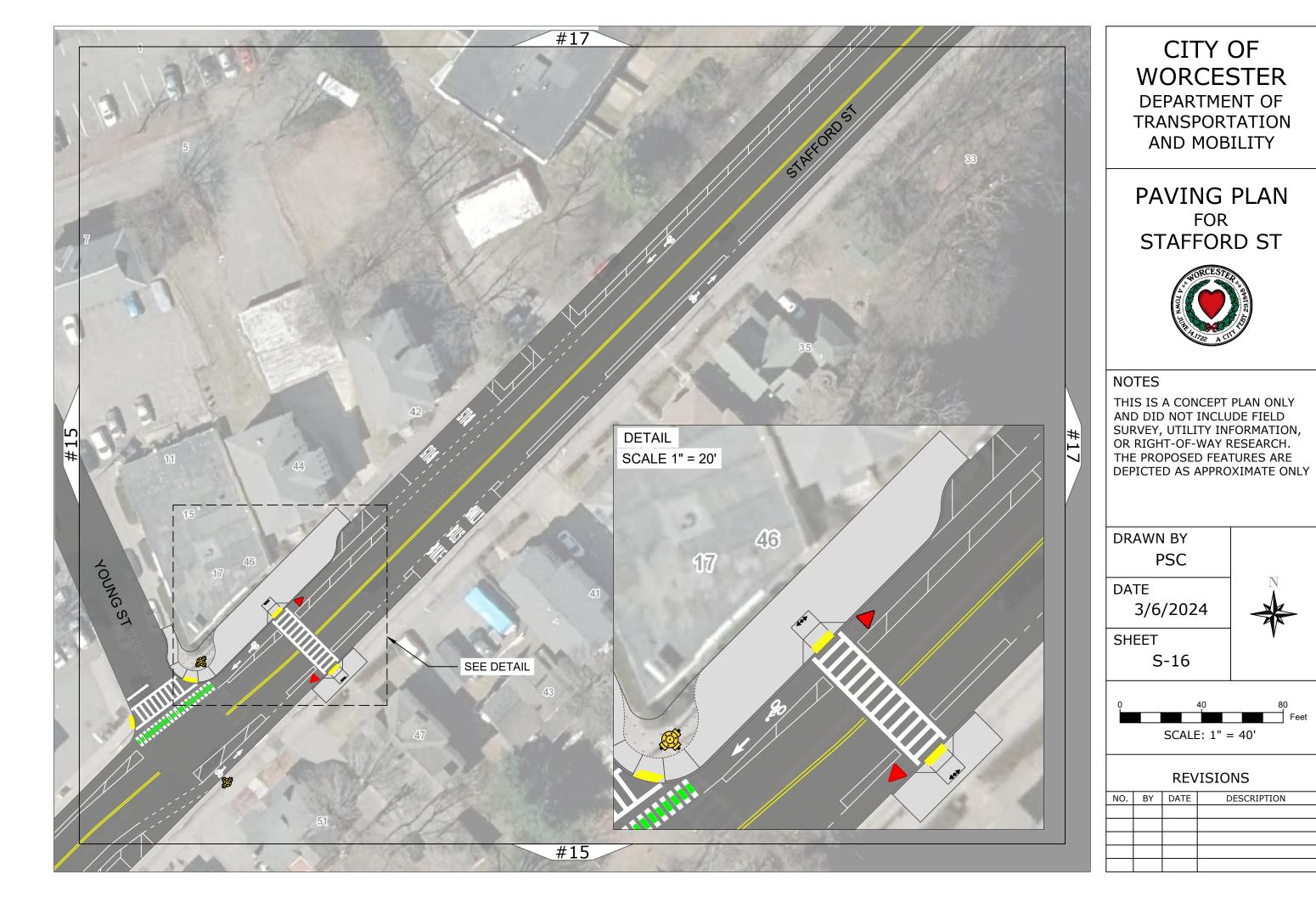


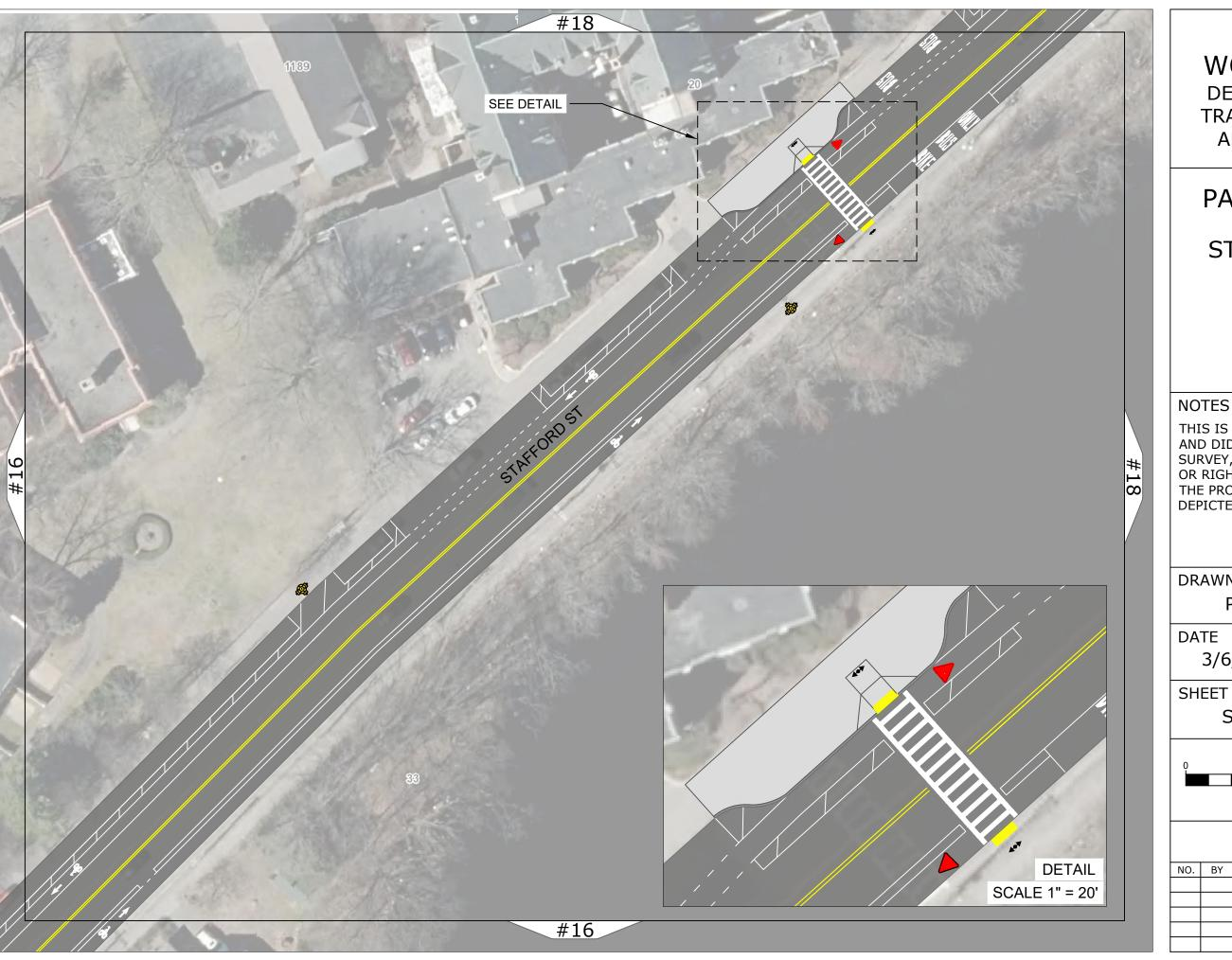












### CITY OF WORCESTER

**DEPARTMENT OF** TRANSPORTATION AND MOBILITY

#### PAVING PLAN FOR STAFFORD ST



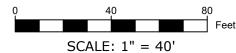
THIS IS A CONCEPT PLAN ONLY AND DID NOT INCLUDE FIELD SURVEY, UTILITY INFORMATION, OR RIGHT-OF-WAY RESEARCH. THE PROPOSED FEATURES ARE DEPICTED AS APPROXIMATE ONLY

DRAWN BY

**PSC** 

3/6/2024

S-17



#### **REVISIONS**

NO.	BY	DATE	DESCRIPTION



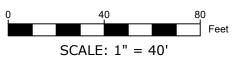
### CITY OF WORCESTER

**DEPARTMENT OF** TRANSPORTATION AND MOBILITY

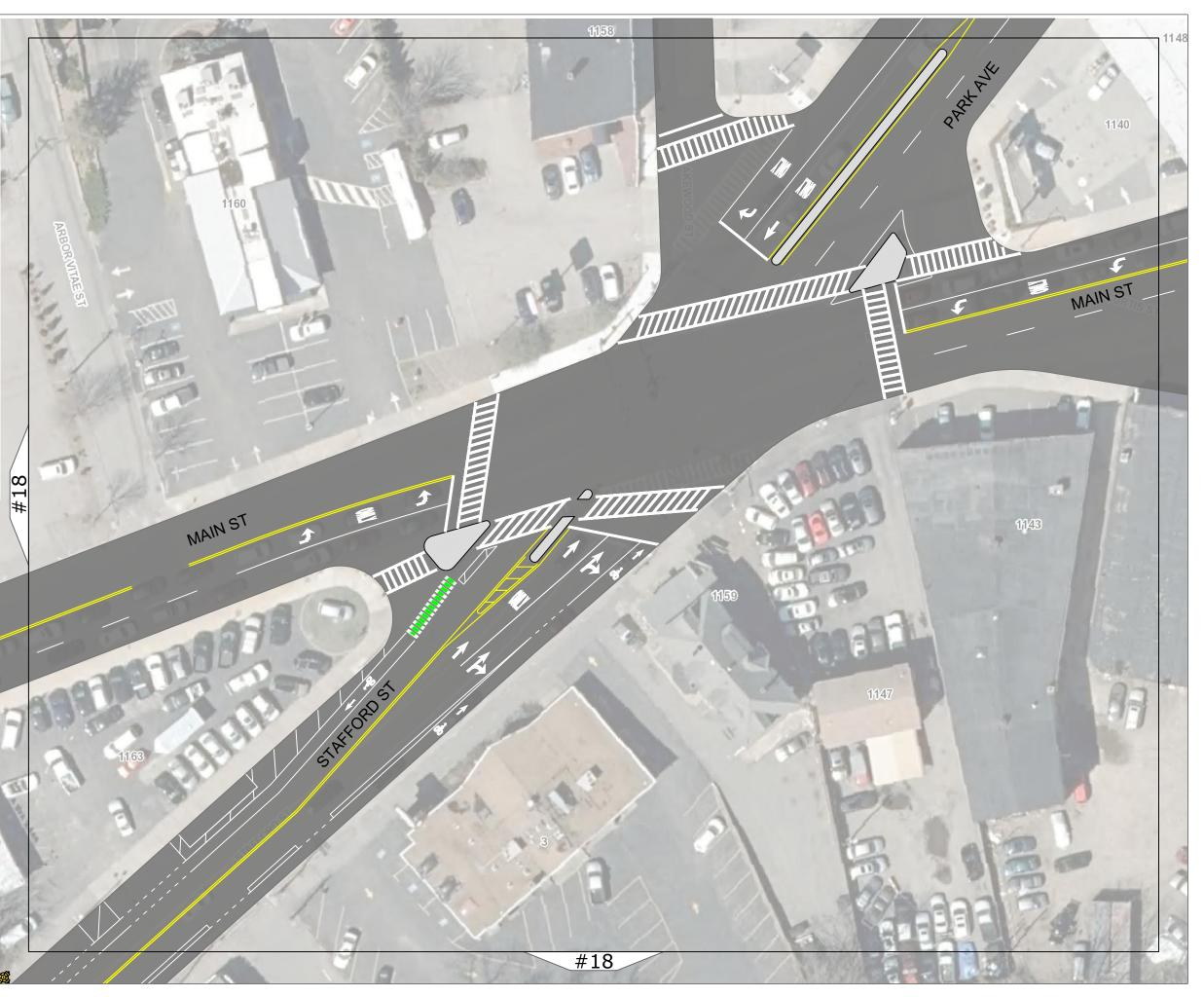
#### PAVING PLAN FOR STAFFORD ST



THIS IS A CONCEPT PLAN ONLY AND DID NOT INCLUDE FIELD SURVEY, UTILITY INFORMATION, OR RIGHT-OF-WAY RESEARCH. THE PROPOSED FEATURES ARE DEPICTED AS APPROXIMATE ONLY



NO.	BY	DATE	DESCRIPTION



## CITY OF WORCESTER

DEPARTMENT OF TRANSPORTATION AND MOBILITY

#### PAVING PLAN FOR STAFFORD ST



#### **NOTES**

THIS IS A CONCEPT PLAN ONLY AND DID NOT INCLUDE FIELD SURVEY, UTILITY INFORMATION, OR RIGHT-OF-WAY RESEARCH. THE PROPOSED FEATURES ARE DEPICTED AS APPROXIMATE ONLY

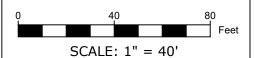
DRAWN BY

PSC

DATE 3/6/2024

S-19

SHEET



#### **REVISIONS**

NO.	BY	DATE	DESCRIPTION